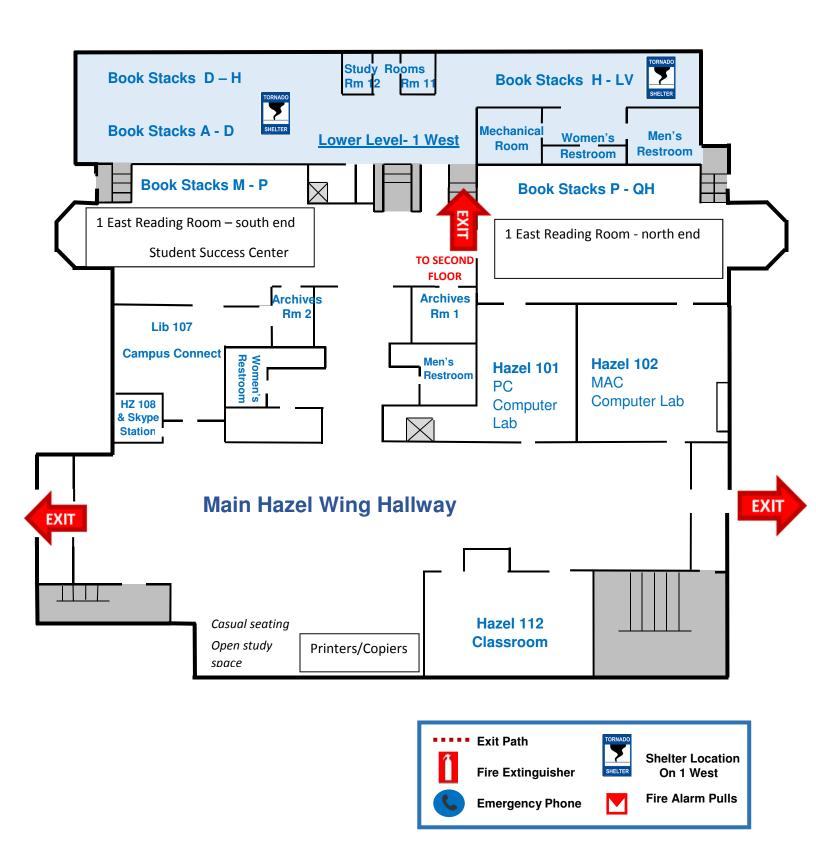


### Reeves Library / Hazel Wing Emergency Map

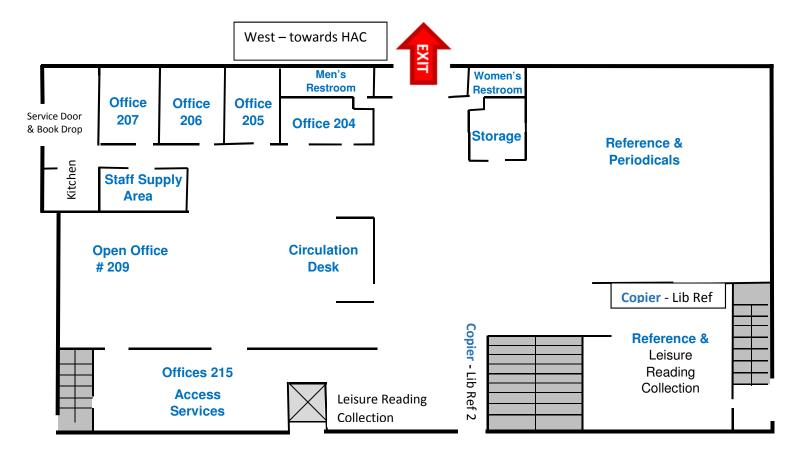
## GROUND LEVEL 1 EAST and 1 WEST



## Reeves Library Emergency Map

#### **REEVES SECOND FLOOR**

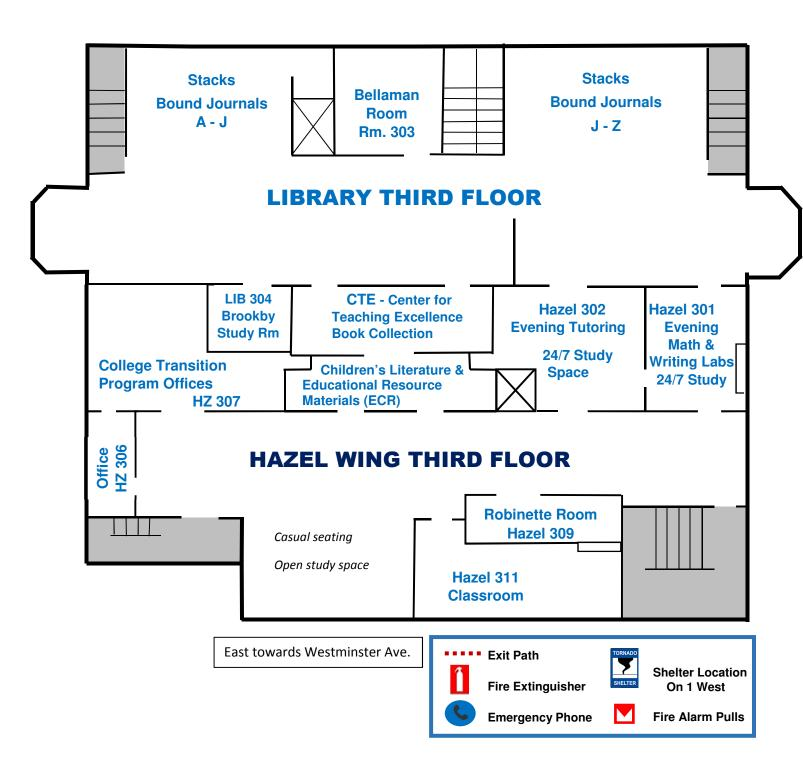
#### **Main Service Area**





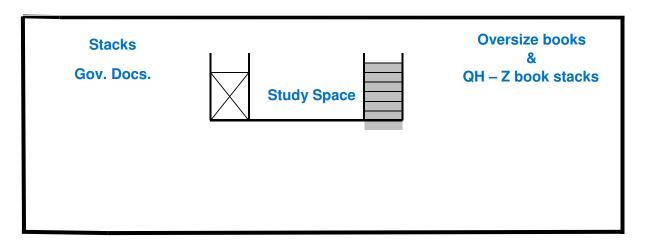


## Reeves Library / Hazel Wing 3<sup>rd</sup> floor Emergency Map



# Reeves Library 4<sup>th</sup> floor Emergency Map

#### **REEVES FOURTH FLOOR**



#### **BASEMENT LEVEL**

